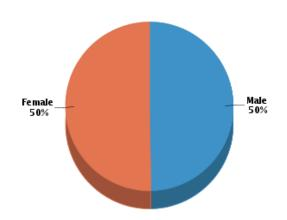
## 2328 W Thomas St, Chicago, IL 60622-3578, Cook County

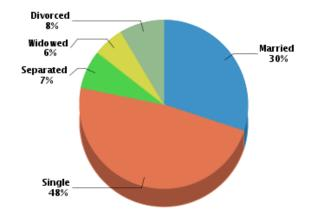
Demographics		В	ased on ZIP Code: 60622
Population			
Summary		Household	
Estimated Population:	52,521	Number of Households:	24,222
Population Growth (since 2000):	-7%	Household Size (ppl):	2.15
Population Density (ppl / mile):	20,167	Households w/ Children:	5,268
Median Age:	36.35		





Gender





#### Housing Summary

SummaryStabilityMedian Home Sale Price:\$335,000Annual Residential Turnover:20.81%Median Dwelling Age:65 years5+ Years in Residency:15.84%Median Value of Home Equity:\$311,178Median Years in Residency:2.21Median Mortgage Debt:\$144,8445+ Years in Residency:2.21

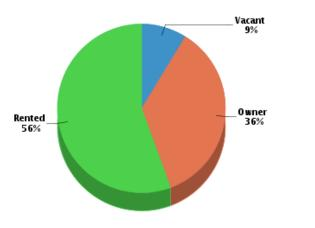
Courtesy of Jordan Thompson, Midwest Real Estate Data, LLC

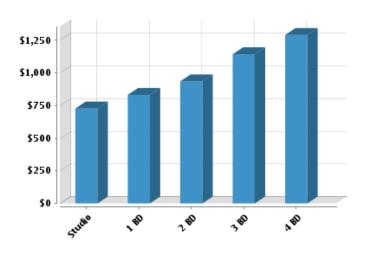
The data within this report is compiled by CoreLogic from public and private sources. If desired, the accuracy of the data contained herein can be independently verified by the recipient of this report with the applicable county or municipality.

#### Neighborhood Profile Generated on 08/27/2013

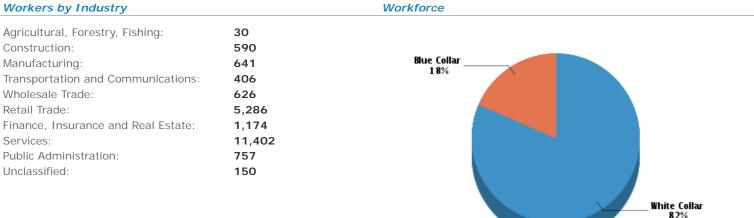
Page 1 of 6

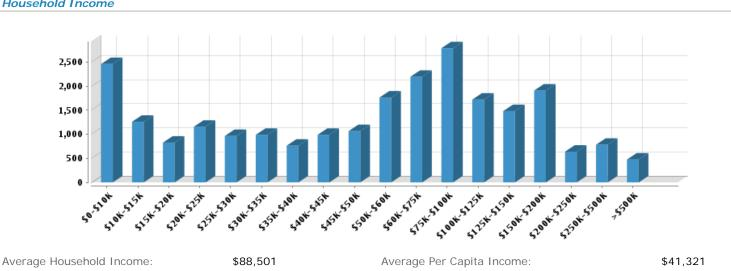
Fair Market Rents





### Quality of Life





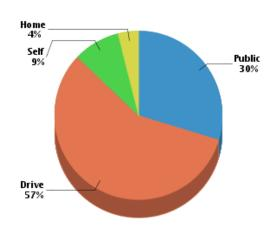
### Household Income

#### Courtesy of Jordan Thompson, Midwest Real Estate Data, LLC

The data within this report is compiled by CoreLogic from public and private sources. If desired, the accuracy of the data contained herein can be independently verified by the recipient of this report with the applicable county or municipality.

#### Neighborhood Profile Generated on 08/27/2013

Page 2 of 6



#### Weather

January High Temp (avg °F):	32.2
January Low Temp (avg °F):	18.3
July High Temp (avg °F):	84.4
July Low Temp (avg °F):	66.3
Annual Precipitation (inches):	38.01

Median Travel Time:

28.58 min

#### **Education**

Educational Climate Index (1)



#### Highest Level Attained

Less than 9th grade:	3,100
Some High School:	2,348
High School Graduate:	5,104
Some College:	4,499
Associate Degree:	1,496
Bachelor's Degree:	11,418
Graduate Degree:	7,456

(1) This measure of socioeconomic status helps identify ZIP codes with the best conditions for quality schools. It is based on the U.S. Census Bureau's Socioeconomic Status (SES) measure with weights adjusted to more strongly reflect the educational aspect of social status (education 2:1 to income & occupation). Factors in this measure are income, educational achievement and occupation of persons within the ZIP code. Since this measure is based on the population of an entire ZIP code, it may not reflect the nature of an individual school. (2) Powered by Onboard Informatics. Information is deemed reliable but not guaranteed. Copyright © 2013 Onboard Informatics. All rights reserved.

#### **Schools**

Radius: 2 mile(s)

#### **Public - Elementary**

			Rating (1)	Rating (2)
K-7th	296		3	****
Pre-K-8th	331	17	5	*****
		13	4	*****
		13	8	*****
K-8th	596	15	4	*****
Pre-K-8th	475	10	2	*****
		9	2	****
	Pre-K-8th Pre-K-8th K-8th Pre-K-8th Pre-K-8th	Pre-K-8th     331       Pre-K-8th     906       Pre-K-8th     301       K-8th     596       Pre-K-8th     475       Pre-K-8th     475	Pre-K-8th   331   17     Pre-K-8th   906   13     Pre-K-8th   301   13     K-8th   596   15     Pre-K-8th   475   10     Pre-K-8th   475   9	Pre-K-8th   331   17   5     Pre-K-8th   906   13   4     Pre-K-8th   301   13   8     K-8th   596   15   4     Pre-K-8th   475   10   2

#### Courtesy of Jordan Thompson, Midwest Real Estate Data, LLC

The data within this report is compiled by CoreLogic from public and private sources. If desired, the accuracy of the data contained herein can be independently verified by the recipient of this report with the applicable county or municipality.

# **Neighborhood Profile**

Generated on 08/27/2013 Page 3 of 6

na Roque De Duprey Elementary Schoo 620 W Hirsch St	0.51	K-8th	83	4	2	*****
ritzker School 009 W Schiller St	0.57	Pre-K-8th		16	5	*****
asalle II Magnet Elementary School 148 N Honore St	0.62	Pre-K-8th	477		7	*****
itchell Elementary School 233 W Ohio St	0.67	Pre-K-8th		18	6	*****
alcott Elementary School 340 W Ohio St	0.9	Pre-K-8th		13	5	*****
oos Elementary School 711 N California Ave	0.97	Pre-K-8th	410	9	2	******
zabeth Peabody Elementary School 44 W Augusta Blvd	1.14	Pre-K-8th		9	2	*****
ummond Elementary School 845 W Cortland St	1.16	Pre-K-8th		17	7	*****
irr Elementary School 21 W Wabansia Ave	1.16	Pre-K-8th	349	13	5	*****
we Elementary Charter School 54 W Superior St	1.17	K-3rd	21			
tes Elementary School 39 N Richmond St	1.18	Pre-K-8th	723	12	2	*****
laski Community Academy 30 W Mclean Ave	1.18	Pre-K-8th		15	4	*****
zano Bilingual School 24 N Cleaver St	1.19	Pre-K-8th		9	3	******
tt Elementary School 06 W Maypole Ave	1.21	Pre-K-8th	245	7	4	*****
ase Elementary School 21 N Point St	1.23	Pre-K-8th		10	3	*****
nes Otis World Language Academy 5 N Armour St	1.24	Pre-K-8th		9	4	****
well Elementary School 20 W Hirsch St	1.29	Pre-K-8th	599	11	2	******
laris Charter Academy 0 N Sawyer Ave	1.3	K-6th	282		2	****
orton School Of Excellence	1.31		318	17	1	
der Montessori Magnet School 22 W Washington Blvd	1.33	Pre-K-5th	360		6	*****
dge Academy 51 W Washington Blvd	1.33	Pre-K-8th	456		6	*****
icago Int'l Cs - Bucktown 35 N Hamilton Ave	1.42	K-8th	670		4	
Ila Cather Elementary School	1.45	Pre-K-8th	222	9	3	
blo Casals Elementary School	1.49	Pre-K-8th	491	11	2	
cob Beidler Elementary School	1.49	Pre-K-8th		12	3	****
Iliam H Brown Elementary School	1.5	Pre-K-8th	214		2	*****
ethe Elementary School	1.51	Pre-K-8th	782	18	6	****
tor Herbert Elementary School	1.52	Pre-K-8th	377	10	2	<b>★</b> ☆☆☆☆
rret B Stowe Elementary School	1.55	Pre-K-8th	925	13		******
pe Institute Learning Academy	1.56	K-4th	358			
meron Elementary School 34 N Monticello Ave	1.66	Pre-K-8th		12	1	****
Ihoun North Elementary School	1.7	Pre-K-8th		9	4	******
arn Cs - North Lawndale	1.74	K-4th	200			
erson Elementary School 6 N Lawndale Ave	1.81	Pre-K-8th	465	13	3	******

Courtesy of Jordan Thompson, Midwest Real Estate Data, LLC

The data within this report is compiled by CoreLogic from public and private sources. If desired, the accuracy of the data contained herein can be independently verified by the recipient of this report with the applicable county or municipality.

# Neighborhood Profile Generated on 08/27/2013

Page 4 of 6

Darwin Elementary School 3116 W Belden Ave	1.82	Pre-K-8th	720	11	3	*****
Learn Cs - Excel 2401 W Congress Pkwy	1.83	K-4th	350			
Laura Ward Elementary School 410 N Monticello Ave	1.86	Pre-K-8th	450	14	6	******
Garfield Park Preparatory Academy 3250 W Monroe St	1.87	K-4th	206			
Faraday Elementary School 3250 W Monroe St	1.87	K-8th	208	7	2	*****
Galapagos Charter School 3814 W Iowa St	1.88	K-8th	350		2	******
Alain Locke Charter Academy 3141 W Jackson	1.93	Pre-K-8th	500		0	*****
Funston Elementary School 2010 N Central Park Ave	1.95	Pre-K-6th	644	15	3	*****

#### Public - Middle/High

Chicago Public School District 299	Distance	Grades	Students	Students per Teacher	GreatSchools Rating (1)	Community Rating (2)
Clemente Achievement Academy High School 1147 N Western Ave	0.08	9th-12th	232	1		
Wells Community Academy High School 936 N Ashland Ave	0.95	9th-12th	630	7	1	*****
Aspira Ramirez Comp Science Cs 1711 N California Ave	0.97	9th-12th	500		2	
Noble St Golder College Preparatory 1454 W Superior St	1.17	9th-12th	591			
Noble St Cs - Noble 1010 N Noble St	1.19	9th-12th	600		4	
George Westinghouse Preparatory 3223 W Franklin Blvd	1.38	9th-10th	280			
Noble St Cs - Rauner 1337 W Ohio St	1.42	9th-12th	621			
Urban Preparatory Cs - East Garfield 2908 W Washington Blvd	1.45	9th-10th	125			
Ogden International High School 1250 W Erie St	1.5	9th-11th	535			
Marine Military Ma & Science Academy 145 S Campbell Ave	1.55	9th-12th	399		2	****
Phoenix Military Academy 145 S Campbell Ave	1.55	9th-12th	438	18	4	*****
Noble St Cs - Chicago Bulls 2040 W Adams St	1.61	9th-10th	850			
Crane Tech Preparatory Common High School 2245 W Jackson Blvd	1.66	9th-12th	950	9	1	
Noble St Cs - Rowe Clark 3645 W Chicago Ave	1.7	9th-12th	585			
Al Raby High School 3545 W Fulton Blvd	1.82	9th-12th	561		1	*****
Whitney Young Magnet High School 211 S Laflin St	1.92	7th-12th	2,177	16	10	*****
John Marshall Metro High School 3250 W Adams St	1.94	9th-12th	1,000	10	1	******
Indiana State Department Of Education	Distance	Grades	Students	Students per Teacher	GreatSchools Rating (1)	Community Rating (2)
Healy School - North 100 N Western Ave	1.27	9th-12th	60			

#### Private

	Distance	Grades	Students	Classrooms	Community Rating (2)
St Helen School 2347 W Augusta Blvd	0.15	Pre-K-8th	315	12	****

Courtesy of Jordan Thompson, Midwest Real Estate Data, LLC

The data within this report is compiled by CoreLogic from public and private sources. If desired, the accuracy of the data contained herein can be independently verified by the recipient of this report with the applicable county or municipality.

# Neighborhood Profile Generated on 08/27/2013

Page 5 of 6

St Nicholas Cathedral School 2200 W Rice St	0.37	Pre-K-8th	175	10	*****
Josephinum Academy 1501 N Oakley Blvd	0.5	7th-12th	120	20	*****
Dr Pedro Albizu Campos High School 2739-41 W Division St	0.52	9th-12th	140	10	
West Town Academy 534 N Sacrameto St	1.13	9th-12th	160	14	
Holy Trinity High School 1443 W Division St	1.13	9th-12th	420	35	*****
Near North Montessori School 1434 W Division St	1.13	Pre-K-8th	575	20	*****
St Mary Of The Angels School 1810 N Hermitage Ave	1.16	Pre-K-8th	125	9	*****
St Stanislaus Kostka School 1255 N Noble St	1.21	Pre-K-8th	210	10	
Humboldt Community Christian School 1847 N Humboldt Blvd	1.23	Pre-K-8th	81	10	*****
St Malachy School 2252 W Washington Blvd	1.27	Pre-K-8th	250	12	
Salem Christian School 2018 N Richmond St	1.35	Pre-K-8th	216	10	*****
St Sylvester School 3027 W Palmer Square	1.58	Pre-K-8th	232	12	*****
Chicago Academy For The Arts 1010 W Chicago Ave	1.72	9th-12th	165	30	*****
Maternity Bvm School 1537 N Lawndale Ave	1.79	K-8th	205		*****
St Josaphat School 2245 N Southport Ave	1.86	Pre-K-8th	225	18	****
St John Berchmans School 2511 W Logan Blvd	1.86	Pre-K-8th	275	12	*****
British School Of Chicago 814 W Eastman St	1.95	Pre-K-12th	485	20	

(1) GreatSchools Ratings provide an overview of a school's test performance. The ratings are based strictly on test score performance for that state's standardized tests. Based on a scale of 1-10. (Public School Test Score Copyright © 2012 GreatSchools.net)
(2) The community rating is the overall rating that is submitted by either a Parent/Guardian, Teacher, Staff, Administrator, Student or Former Student. There will be only one rating that is submitted by either a Parent/Guardian, Teacher, Staff, Administrator, Student or Former Student. There will be only one rating that is submitted by either a Parent/Guardian, Teacher, Staff, Administrator, Student or Former Student.

(a) Powered by Onboard Informatics. Information is deemed reliable but not guaranteed. Copyright © 2013 Onboard Informatics. All rights reserved.

#### Local Businesses

Eating - Drinking

#### Radius: 1.00 mile(s)

<u></u>	Address	Phone #	Distance	Description
Subway	1129 N Western Ave	(773) 276-2383	0.07	Restaurants - Deli
Bite Cafe	1039 N Western Ave	(773) 395-2483	0.09	Restaurants
Empty Bottle	1035 N Western Ave	(773) 276-3600	0.09	Bars
Lockdown Bar & Grill	1024 N Western Ave	(773) 687-8565	0.12	Restaurants
Andrzej Grill & Restaurant	1022 N Western Ave	(773) 489-3566	0.12	Restaurants

#### Shopping

	Address	Phone #	Distance	Description
Kstarke Records	1109 N Western Ave	(773) 772-4880	0.06	Records Tapes And Compact Discs - Retail
Mriya Of Chicago	1025 N Western Ave	(773) 276-2989	0.11	Magazines - Dealers
E & W Dollar Store	1001 N Western Ave	(773) 772-2008	0.15	Retail Shops
Cvs Pharmacy	2418 W Division St	(773) 486-5782	0.15	Pharmacies
Kosirog Rexall Pharmacy	1000 N Western Ave # 1	(773) 486-3998	0.16	Pharmacies - Independent Drug Store

(1) Powered by Onboard Informatics. Information is deemed reliable but not guaranteed. Copyright © 2013 Onboard Informatics. All rights reserved.

Courtesy of Jordan Thompson, Midwest Real Estate Data, LLC

The data within this report is compiled by CoreLogic from public and private sources. If desired, the accuracy of the data contained herein can be independently verified by the recipient of this report with the applicable county or municipality.